

Agenda

- 1.Welcome
- 2. Project Overview
- 3. Key Topics
 - Mobility and Parking
 - Placemaking and Land Use
 - Infrastructure and Flooding
- 4. Open House: Break-Out Discussion
- 5. Wrap Up / Next Steps

Welcome





Adam Rak Mayor

City of San Carlos Team



Al Savay

Community & Economic

Development Director



Lisa PorrasPlanning Manager



Megan Wooley-Ousdahl

Project Manager, Senior Planner

Larger Project Team



Perkins&Will





Prime Consultant, Urban Design

Environmental Planning

Transportation Planning















General Plan Update

2

Project Overview

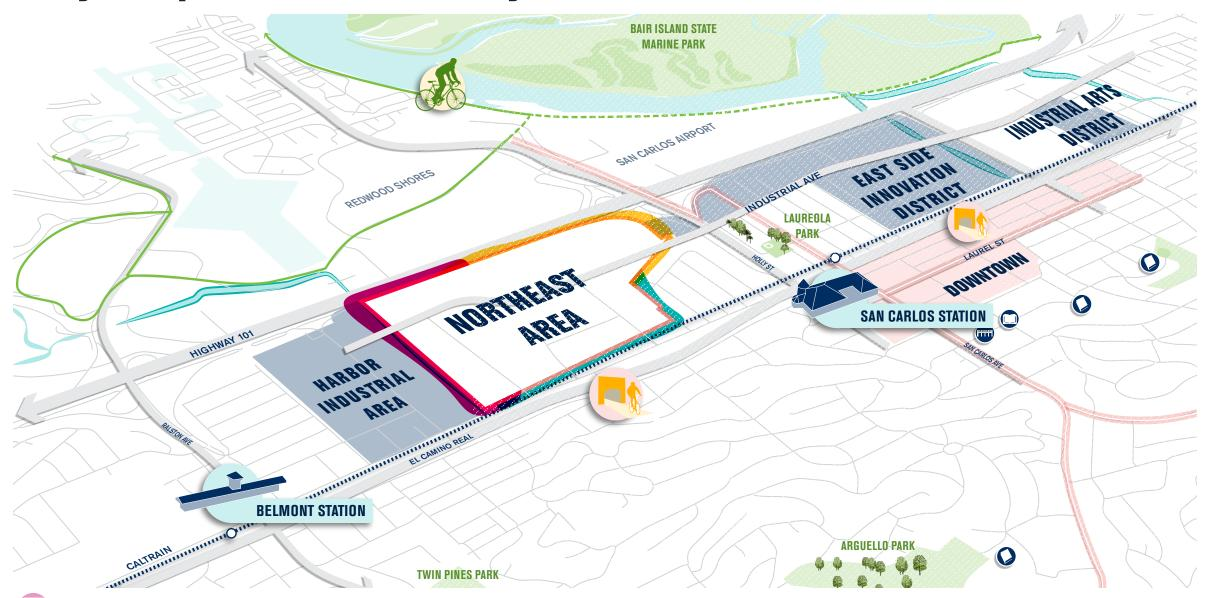
Where is the Northeast Area?



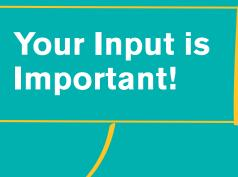


San Carlos

Why A Specific Plan? Why Now?



The Specific Plan as a Vehicle for Positive Change









Calibrate the Right Mix of Uses



Improve Access for All Modes of Transportation



Develop District
Parking Strategies



Champion District Resiliency




Address Flooding Issue and other Environmental Issues

Building on San Carlos' Most Recent Planning Efforts











Economic Development Plan (2021-2024)

(2021)

Bicycle and Pedestrian Master Plan

(2020)

Climate Mitigation and Adaptation Plan

(2021)

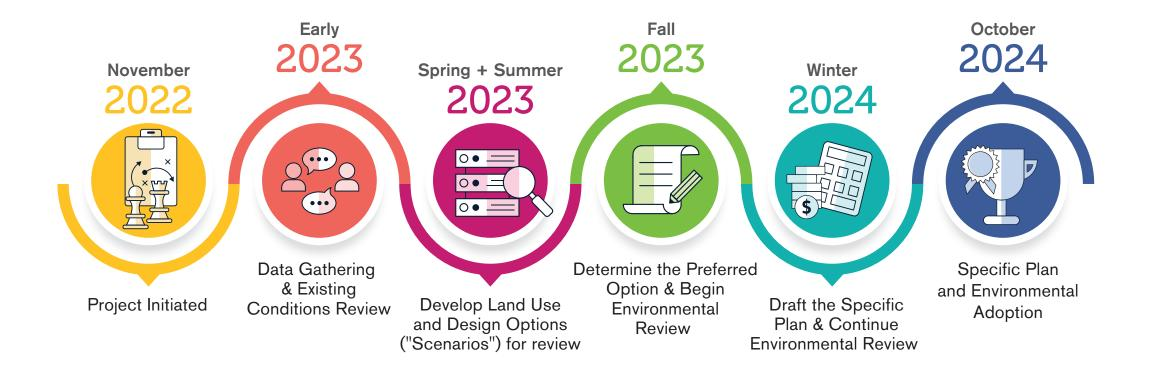
General Plan Housing Element

(Updated in 2023)

East Side Innovation District Vision Plan

(2021)

Community Opportunities to Provide Input



The Intent of Today's Workshop

To hear your thoughts about current issues and your vision for the Northeast Area's future

Mentimeter

San Carlos Northeast Area Specific Plan Community Workshop #1

Go to

www.menti.com

Enter the code

2243 8870



Or use QR code

















3 Key Topics


Mobility and Parking












Land Use & Placemaking













Flooding and Infrastructure











Open House: Breakout Discussion

Stay Involved

Sign up at the project website for news and updates:

www.sancarlosnortheastplan.com

Questions? Please contact: advanceplanning@cityofsancarlos.org

Breakout Room Topics



Mobility and Parking



Placemaking and Land Use



Infrastructure and Flooding

Workshop Overview

--Click Join--

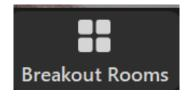


- 1. Join any one of the three rooms to receive an overview of the three topics and provide input or ask questions (transition every 30 min)
- 2. Transition to another Room to join a discussion on another topic (use the Breakout Room icon at the bottom of your screen to bring up the room menu)

You are free to move amongst rooms and/or leave the meeting at any time

The workshop will adjourn at 8pm –



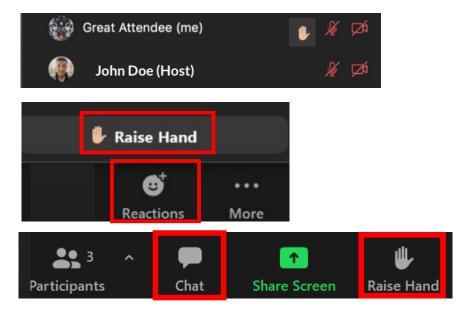


How to Participate

<u>VERBAL COMMENTS</u> – provide verbal comments via Raise Hand feature (either on computer or by dialing *9 on your phone). The room facilitator will recognize you and unmute your mic.

<u>WRITTEN COMMENTS</u> - use the CHAT feature to provide your questions or comments and the meeting notetakers will add them to the virtual whiteboard.

Raise Hand + CHAT





Stay Involved

Sign up at the project website for news and updates:

www.sancarlosnortheastplan.com

Questions? Please contact: advanceplanning@cityofsancarlos.org